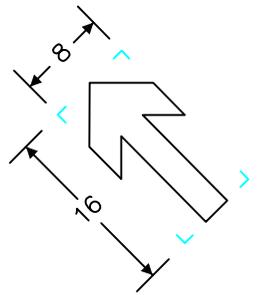
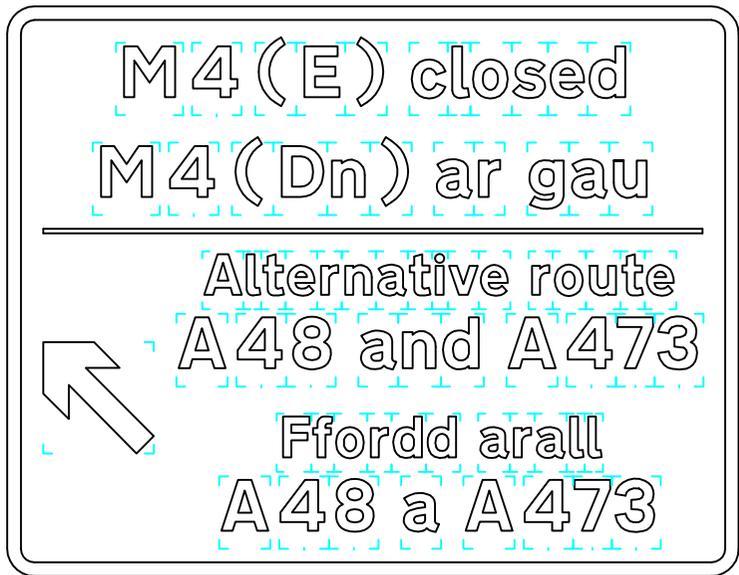


Diversion by symbols



Diversion by route numbers



▲ 75 min 'x'-ht.
▼ 400 max 'x'-ht.

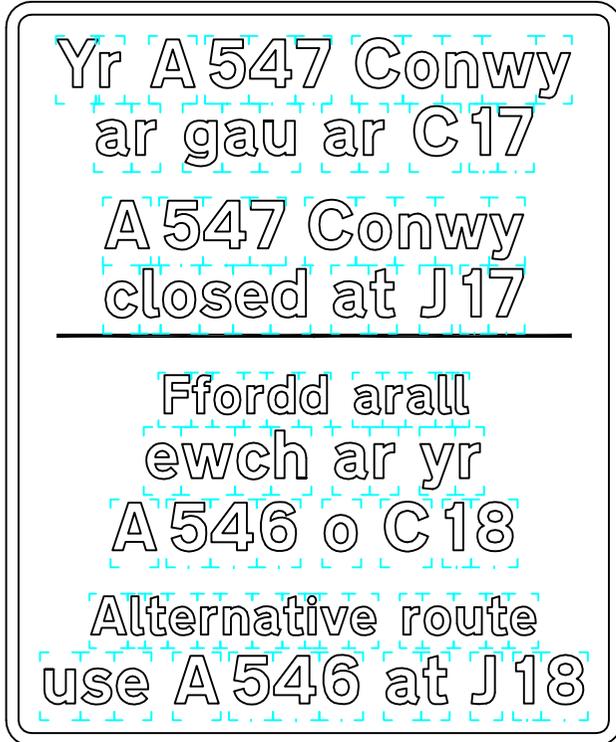
▲ 60 min 'x'-ht.
▼ 320 max 'x'-ht.

▲ 75 min 'x'-ht.
▼ 400 max 'x'-ht.

Notes: -

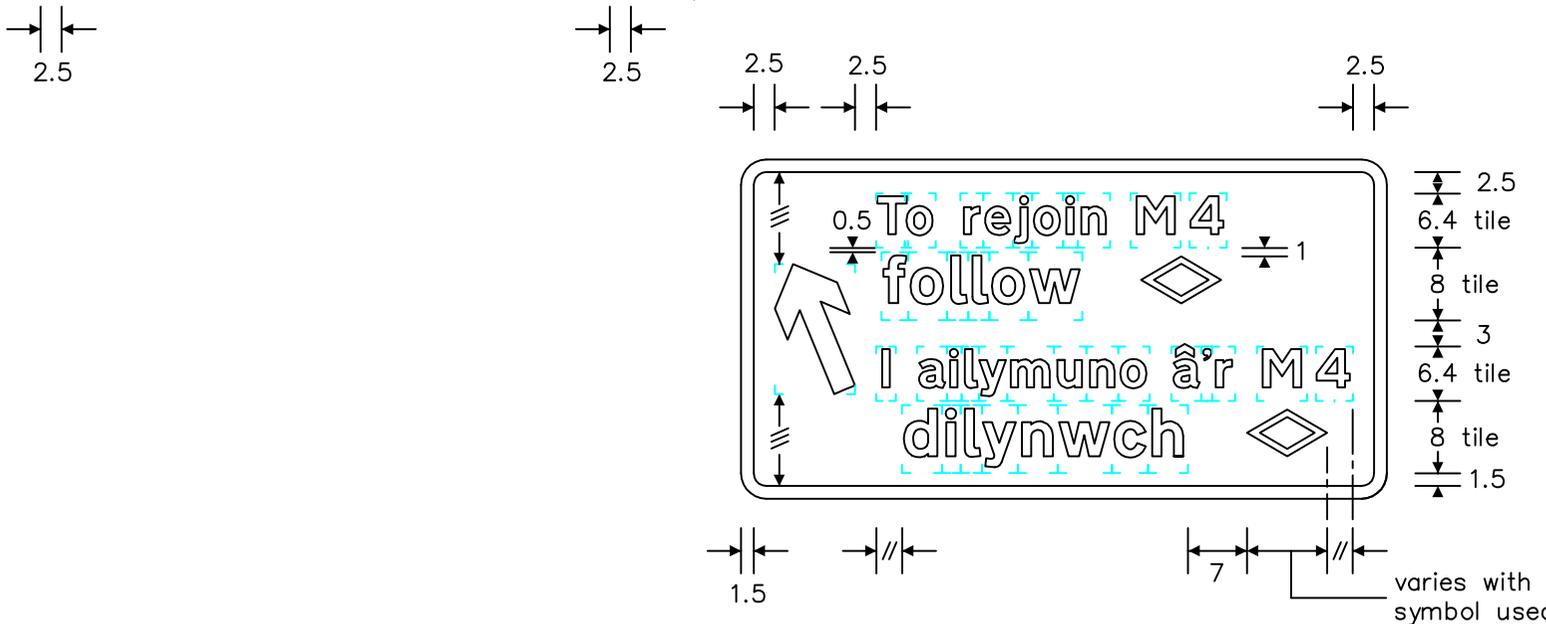
1. The legends are from the Transport Heavy alphabet at the 'x'-heights shown.
2. Details of the diversion route symbols are given on drawing S 56 sheet 1.
3. The outlines of the tiles do not form part of the sign.
4. The colours are as follows: -
Background _____ Yellow
Legend, underline, symbol, _____ Black
arrow and border
5. The 'x'-heights shown are given in millimetres, all other dimensions are given in stroke widths related to the large 'x'-height ($1s/w = 1/4 \times \text{'x'-height}$).
6. The illumination of the sign must accord with the requirements of the current 'Traffic Signs Regulations and General Directions'.
7. The order of languages may be reversed if required.
8. See sheets 2 and 3 for additional dimensions and variants

REVISIONS	
1.	Redrawn & notes amended 25.8.00
2.	'x'-hts. & notes amended 8.10.04
3.	Notes amended 17.9.07
4.	Variants added to sheets 2 and 3 16.2.12
Before using this drawing, confirm with RNM3 Division that it has not been superseded.	
Drn.	A.T.I.
Appd.	
Chkd.	Appl. date 28.1.98
Issue: 30.3.12	
Scale: Photo-reduced	
Title	
Temporary Signs	
DIVERSION ROUTE AHEAD	
WELSH GOVERNMENT	
Drwg. no.	WAG/P 2716
Sheet 1 of 3	



Notes: -

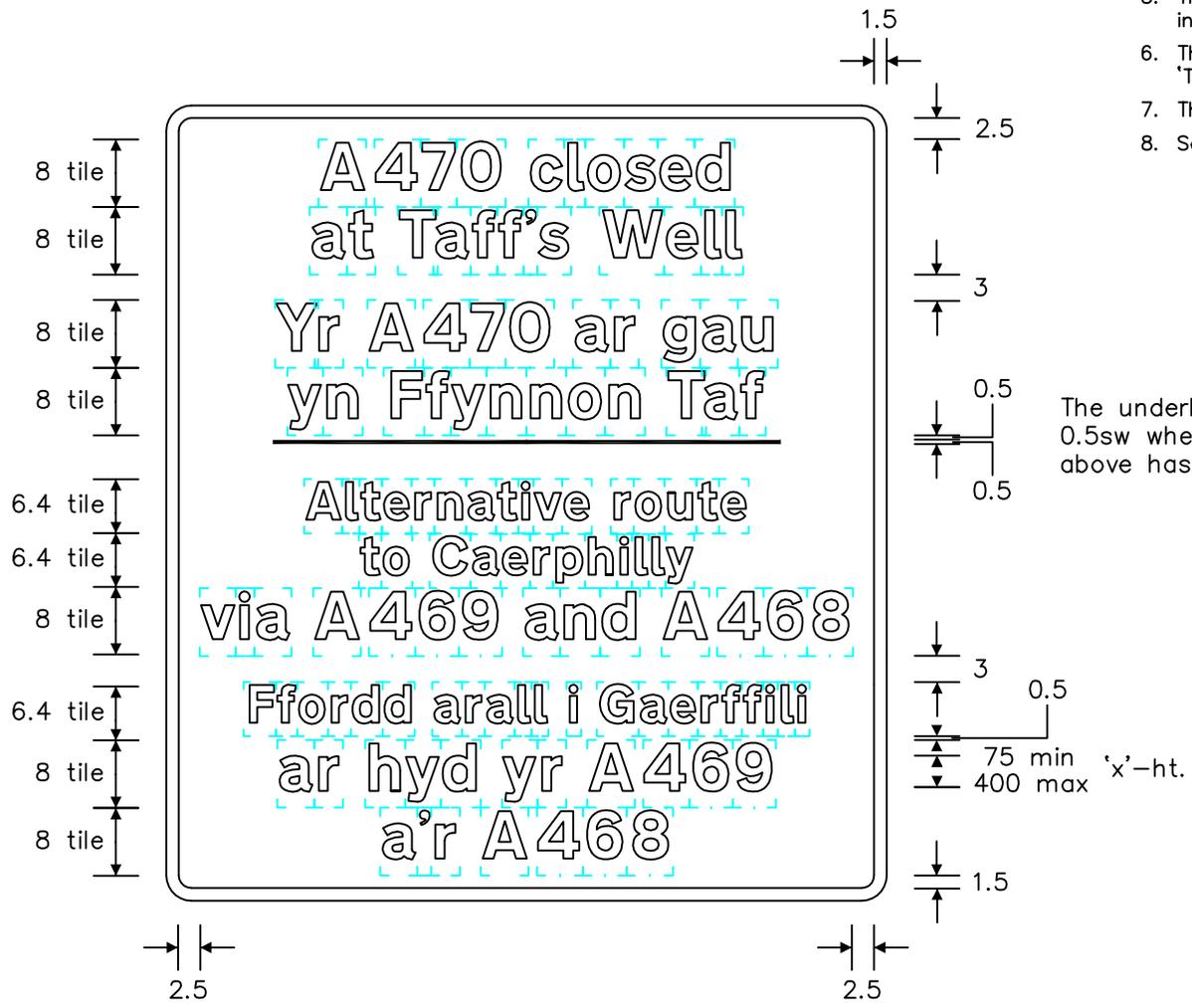
1. The legends are from the Transport Heavy alphabet at the 'x'-heights shown.
2. Details of the diversion route symbols are given on drawing S 56 sheet 1.
3. The outlines of the tiles do not form part of the sign.
4. The colours are as follows: -
Background _____ Yellow
Legend, underline, symbol, _____ Black
arrow and border
5. The 'x'-heights shown are given in millimetres, all other dimensions are given in stroke widths related to the large 'x'-height ($1s/w = 1/4 \times \text{'x'-height}$).
6. The illumination of the sign must accord with the requirements of the current 'Traffic Signs Regulations and General Directions'.
7. The order of languages may be reversed if required.
8. See sheets 1 and 3 for additional dimensions and variants



REVISIONS	
1.	Redrawn & notes amended 25.8.00
2.	'x'-hts. & notes amended 8.10.04
3.	Notes amended 17.9.07
4.	Variants added to sheets 2 and 3 16.2.12
Before using this drawing, confirm with RNM3 Division that it has not been superseded.	
Drn.	A.T.I. Appd.
Chkd.	Appl. date 28.1.98
Issue: 30.3.12	
Scale: Photo-reduced	
Title Temporary Signs	
DIVERSION ROUTE AHEAD	
WELSH GOVERNMENT	
Drwg. no.	WAG/P 2716 Sheet 2 of 3

Notes: -

1. The legends are from the Transport Heavy alphabet at the 'x'-heights shown.
2. Details of the diversion route symbols are given on drawing S 56 sheet 1.
3. The outlines of the tiles do not form part of the sign.
4. The colours are as follows: -
Background _____ Yellow
Legend, underline, symbol, _____ Black
arrow and border
5. The 'x'-heights shown are given in millimetres, all other dimensions are given in stroke widths related to the large 'x'-height ($1s/w = 1/4 \times \text{'x'-height}$).
6. The illumination of the sign must accord with the requirements of the current 'Traffic Signs Regulations and General Directions'.
7. The order of languages may be reversed if required.
8. See sheets 1 and 2 for additional dimensions and variants



The underline is moved down by 0.5sw when the legend immediately above has a decender.

REVISIONS	
1.	Redrawn & notes amended 25.8.00
2.	'x'-hts. & notes amended 8.10.04
3.	Notes amended 17.9.07
4.	Variants added to sheets 2 and 3 16.2.12
Before using this drawing, confirm with RNM3 Division that it has not been superseded.	
Drn.	A.T.I.
Appd.	
Chkd.	
Appl. date	28.1.98
Issue: 30.3.12	
Scale: Photo-reduced	
Title	
Temporary Signs	
DIVERSION ROUTE AHEAD	
WELSH GOVERNMENT	
Drwg. no.	WAG/P 2716
Sheet 3 of 3	