





Prifffordd i'w newid i lwybr march
Highway to be converted into public bridleway



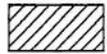
Ffordd stad (i'w fabwysiadu fel ffordd gyhoeddus o dan y Ddeddf Prifffordd, 1980) /
New estate road (to be adopted as a public road under the Highways Act 1980)



Cilffordd gyhoeddus /
Public byway



Rhan o'r gilffordd sydd wedi'i chau o dan Adran 247, Deddf Cynllunio Gwlad a Thref 1990 /
Section of byway stopped up under Section 247, Town and Country Planning Act 1990



WELSH GOVERNMENT/
LLYWODRAETH CYMRU
TRANSPORT/TRAFNIDIAETH

THE EXTINGUISHMENT OF
VEHICULAR RIGHTS (FORMER
DICKIES BOAT YARD, GARTH ROAD,
BANGOR, GWYNEDD) ORDER 2013

GORCHYMYN DILEU HAWLIAU I
GERBYDAU (HEN IARD GYCHOD
DICKIES, Ffordd Garth, Bangor,
Gwynedd) 2013

Deposited Plan/Y Plan a adneuwyd
File No/ Rhif y Ffeil: qA1043064

The Welsh Ministers hereby certify that this is the plan referred to in **THE EXTINGUISHMENT OF VEHICULAR RIGHTS (FORMER DICKIES BOAT YARD, GARTH ROAD, BANGOR, GWYNEDD) ORDER 2013**

Mae Gweinidogion Cymru drwy hyn yn ardstio mai dyma'r plan y cyfeirir ato yn y **GORCHYMYN DILEU HAWLIAU I GERBYDAU (HEN IARD GYCHOD DICKIES, Ffordd Garth, Bangor, Gwynedd) 2013**

Dated/ Dyddiedig:
21 May/Mai 2013

R Morgan
R MORGAN

Head of Asset Management and Standards /
Pennaeth Rheoli Asedau a Safonau
Welsh Government/
Llywodraeth Cymru

0 25 50 100 Medrau / Metres

Cyfeirnod grid / Grid reference:- 258, 372



Adran 249, Deddf Cynllunio Gwlad a Thref 1990
Section 249, Town and Country Planning Act 1990

© Hawlfraint y Goron a hawliau ddata 2011 Arolwg Ordans 100023387
© Crown copyright and database rights 2011 Ordnance Survey 100023387

1:1250 @ A4